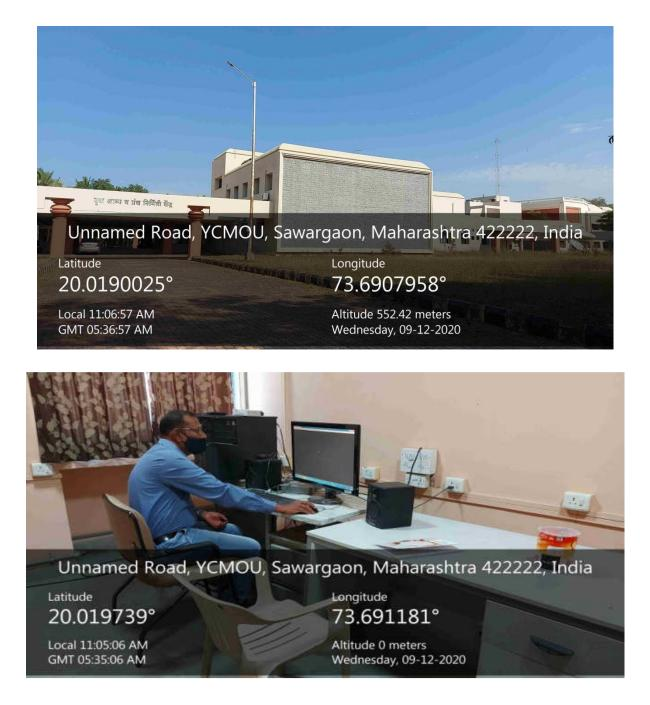
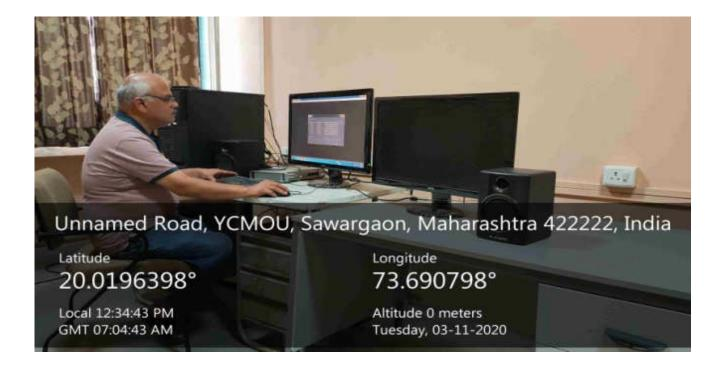


Yahwantrao Chavan Maharashta Open University, Nashik


4.2.6 Facilities for audio, video and e-content development available and are in use at the institution





Latitude 20.0225991°

Local 01:24:58 PM GMT 07:54:58 AM Longitude 73.6924324°



Latitude 20.0206928°

Local 12:47:03 PM GMT 07:17:03 AM



Altitude 0 meters Thursday, 29-10-2020



Latitude 20.0197408°

Local 11:04:33 AM GMT 05:34:33 AM Longitude 73.6912041°

Altitude 0 meters Wednesday, 09-12-2020

Latitude 20.0196385°

Local 03:06:49 PM GMT 09:36:49 AM Longitude 73.6907997°



Latitude 20.0196396°

Local 03:00:35 PM GMT 09:30:35 AM Longitude 73.6908073°

Latitude 20.0225991°

Local 02:18:23 PM GMT 08:48:23 AM Longitude 73.6924324°



Latitude 20.0225991°

Local 02:06:53 PM GMT 08:36:53 AM Longitude 73.6924324°

Latitude 20.0225991°

Local 02:18:04 PM GMT 08:48:04 AM Longitude 73.6924**3**24°



Latitude 20.0213733°

1:::1

Local 12:28:18 PM GMT 06:58:18 AM Longitude 73.6921876°

In the state of th

NONDRAMANAN MANANTATION IN TRAVELLAR IN THE

0

annunnunnunnunnunnunnunnun annam

Altitude 549.2 meters Thursday, 10-12-2020